

### Monitoring global changes and water management strategies in Mediterranean mountain environments: hydro-socio-eco-meteorological observations in the Cévennes Mountains (Southeast France)

Valentin Wendling, Pierre-Alain Ayral, Juliette Cerceau, Judicaël Arnaud, Guillaume Artigue, Brice Boudevillain, Jérôme Demarty, Nanée Chahinian, Christelle Batiot-Guilhe, Jérôme Le Coz, et al.

#### ▶ To cite this version:

Valentin Wendling, Pierre-Alain Ayral, Juliette Cerceau, Judicaël Arnaud, Guillaume Artigue, et al.. Monitoring global changes and water management strategies in Mediterranean mountain environments: hydro-socio-eco-meteorological observations in the Cévennes Mountains (Southeast France). 2nd TERENO-OZCAR Conference, Sep 2023, Bonn, Germany. 2023. hal-04285490

#### HAL Id: hal-04285490 https://imt-mines-ales.hal.science/hal-04285490

Submitted on 15 Nov 2023

**HAL** is a multi-disciplinary open access archive for the deposit and dissemination of scientific research documents, whether they are published or not. The documents may come from teaching and research institutions in France or abroad, or from public or private research centers. L'archive ouverte pluridisciplinaire **HAL**, est destinée au dépôt et à la diffusion de documents scientifiques de niveau recherche, publiés ou non, émanant des établissements d'enseignement et de recherche français ou étrangers, des laboratoires publics ou privés.

# Monitoring global changes and water management strategies in Mediterranean mountain environments: hydro-socio-eco-meteorological observations in the Cévennes Mountains (Southeast France).

V. Wendling 1\*, P-A. Ayral <sup>2</sup>, J. Cerceau <sup>1</sup>, J. Arnaud <sup>3</sup>, G. Artigue <sup>1</sup>, B. Boudevillain <sup>4</sup>, J. Demarty <sup>5</sup>, N. Chahinian <sup>5</sup>, C. Guilhe-Batiot <sup>5</sup>, J. Le Coz <sup>6</sup>, G. Nord <sup>4</sup>, C. Ollivier <sup>5</sup>, I. Ruin <sup>4</sup>, A. Johannet <sup>1</sup>, D. Josselin <sup>2</sup>




\* valentin.wendling@mines-ales.fr <sup>1</sup> HSM, Univ Montpellier, CNRS, IRD, IMT Mines Alès, Alès, France <sup>2</sup> ESPACE, CNRS, Saint-Christol-lès-Alès, France <sup>3</sup> Comité Départemental de Spéléologie de l'Ardèche, Chauzon, France <sup>4</sup> IGE, Univ. Grenoble Alpes, INRAE, CNRS, IRD, Grenoble INP, Grenoble, France <sup>5</sup> HSM, Univ Montpellier, CNRS, IRD, IMT Mines Alès, Montpellier, France <sup>6</sup> RIVERLY, INRAE, Lyon, France



### **Mont Lozère**

Hydrology in Mediterranean Mountainous experimental catchments





## **Olivier de Serres**

Hydrology in Mediterranean farmland hills : Flash floods, hydrometeorology, water pathways, erosion and river fluxes



**Five experimental catchments** (0.2 to 12km<sup>2</sup>) located on granitic substratum have been monitored since 1981. Ranging from 900 to 1 500 m of altitude, these catchments have different land covers: grassland, resinous, deciduous and mixied forests.

### **Parameters**:

Atmosphere : rain, insolation, relative humidity, temperature, wind speed and direction

River flow : level, discharge, water temperature, geochemistry



### **Les Plantiers**

A living Lab dedicated to water scarcity resilience Galeizon is a meso-scale catchment (85 km<sup>2</sup>) mostly forested with some farmland and villages. There is no large hydraulic installations in the watershed and its flow is natural ("wild river site" label).

### **Parameters**:

Sandstone

Chalk


Clay

Sands

Limestone, marl

Atmosphere : rain

**River flow** : level, discharge, temperature, sedimentary fluxes (in 2023)





Olivier de Serres corresponds to three nested catchments : Gazel (3 km<sup>2</sup>), Claduègne (43 km<sup>2</sup>) and Auzon (116 km<sup>2</sup>). It is an agricultural area with pastures, vineyards and Mediterranean Garrigue. The catchments' upstream are located on a basaltic plateau (900m), their downstream parts on sedimentary rocks (limestones and marls). Sites are monitored since 2011, with a high-resolution hydro-meteorological sampling in 2012-2016.

### **Parameters**:

Atmosphere: air temperature and humidity, wind speed and direction, solar radiation, surface temperature, air pressure, precipitation, drop size Soil : water content, temperature

River flow : level, discharge, surface velocity (radar & large-scale particle image velocimetry), turbidity, temperature, conductivity, sediments (sampling during floods)



Les Plantiers (250 inhabitants., 1 200 during summer, 31 km<sup>2</sup>) was one of the municipalities particularly impacted by floods in 2020 and the severe **drought** in 2022 in the Cévennes area. Created in June 2023, the Living Lab's main objective is to cross local and scientific knowledge for helping inhabitants to use, save and manage the water in the context of resource scarcity.

### **Planned observations**:

Socio-hydrology: survey, participative cartography, participative hydro-meteorological measurements, hydro-social trajectories, identification of local hydrological knowledge Atmosphere : rain River flow : level, discharge

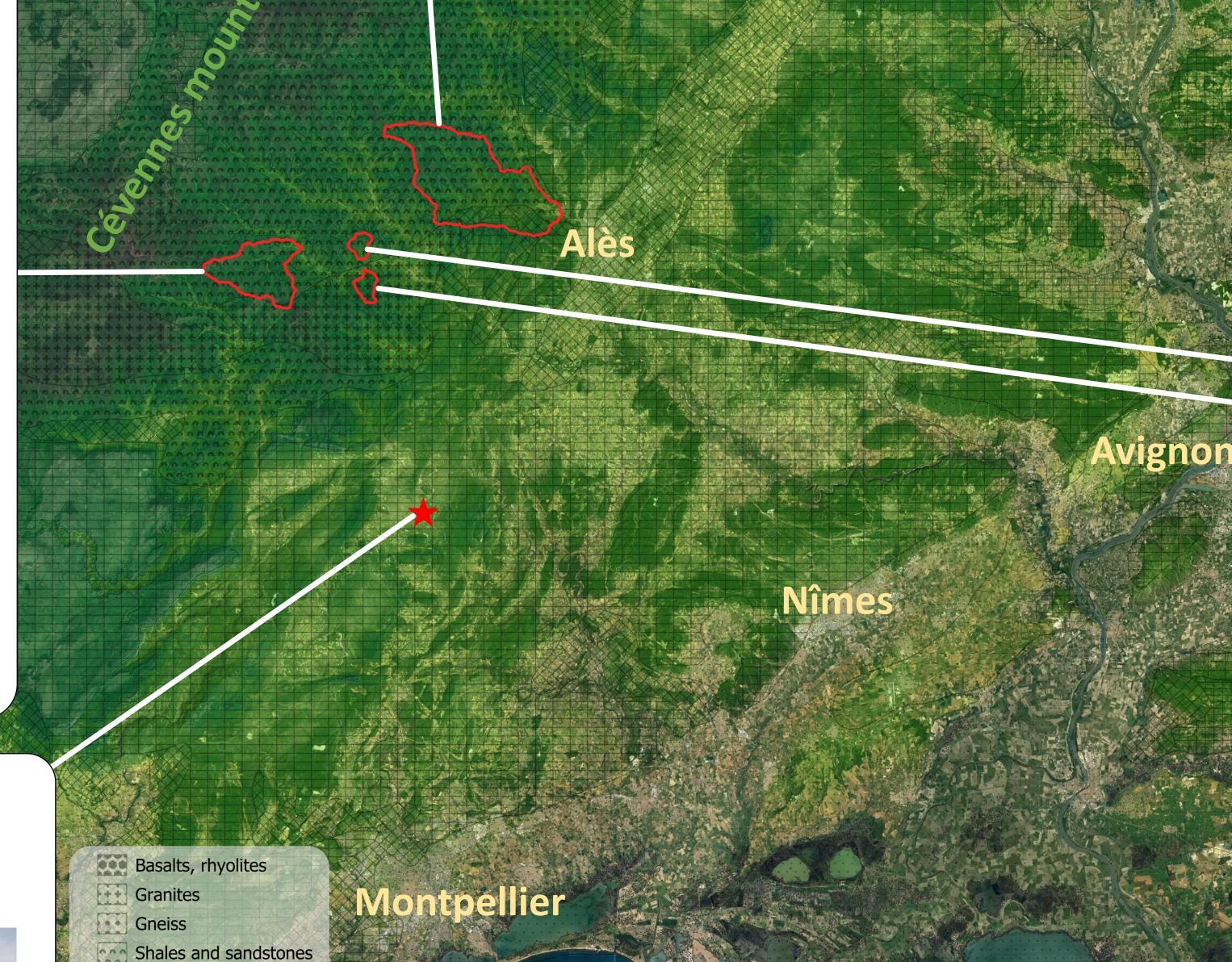
Partners : citizens and officials Les Danters ausses evennes

ZN Zone Cirad G-EAU SETS



agropolis fondation

Evapotranspiration in Mediterranean scrubland



### Valescure

Flash flood, low flow, water pathways, and hydro-sedimentary fluxes



This site is representative of the Cévennes area, ranging between 230 and 815 m with a granite bedrock. Forest covers 98% of this site. Many "ancient hydraulic installations" are present: terraces, cross bars and tancats (dry stone works barring the talwegs – See photo). Four nested catchment are monitored since 2003 : Valescure aval (4 km<sup>2</sup>), Abrits (0.6 km<sup>2</sup>), - Cartaou (0.8 km<sup>2</sup>) and Bastide (0.4 km<sup>2</sup>). Since 2017 the Rieu catchment (4km<sup>2</sup>) has been monitored, it is a similar catchment but on a schist bedrock.

### **Parameters**:

Atmosphere: rain, insolation, relative humidity, temperature, wind speed Soil: water content River flow: level, discharge, temperature, sedimentary fluxes since 2022



The Ceyrac site was instrumented to improve our knowledge of the adaptation of native plants (juniper, thistle, boxwood...) to the Mediterranean climate in 2019. The various components of the water and energy cycles are monitored with a high time resolution. This site is located close to an intermittent river.

#### **Parameters**:

Atmosphere: temperature, humidity, pressure, wind speed and direction, solar and thermal radiation, photosynthesis radiation, surface temperature, precipitation, gases concentrations (H2O, CO2) Soil: temperature, moisture, heat flux River flow: level, discharge

Under climate and global change, the Cévennes socio-ecosystems suffer from water scarcity and sometimes poor water quality. We are setting up socio-eco-hydrological observatories to monitor the adaptative evolution to these issues. This set up began 15 years ago with the study of flash floods risk and matter transport risk awareness and human behaviours during and between hydroclimatic crise. The ongoing socio-eco-hydrological monitoring is co-constructed with citizens and local policymakers in order to use science to advise decision making toward durability and resilience.

Cévennes sites are part of the upcoming eLTER platform P3M : Mediterranean Plain, Piedmont and Plateau.

In addition to long-term monitoring, this sites are privileged supports to test new measurement techniques and build interdisciplinary and participatory research projects. We welcome collaborations and provide a local expertise to projects requiring sites in Mediterranean mountains.

Data are free access on observatories website:

OHM-CV: <u>https://ohmcv.osug.fr/</u>



